

16th ERVO Annual Meeting
June 11-12, 2014
CSIC (UTM-CMIMA), Barcelona (Spain)

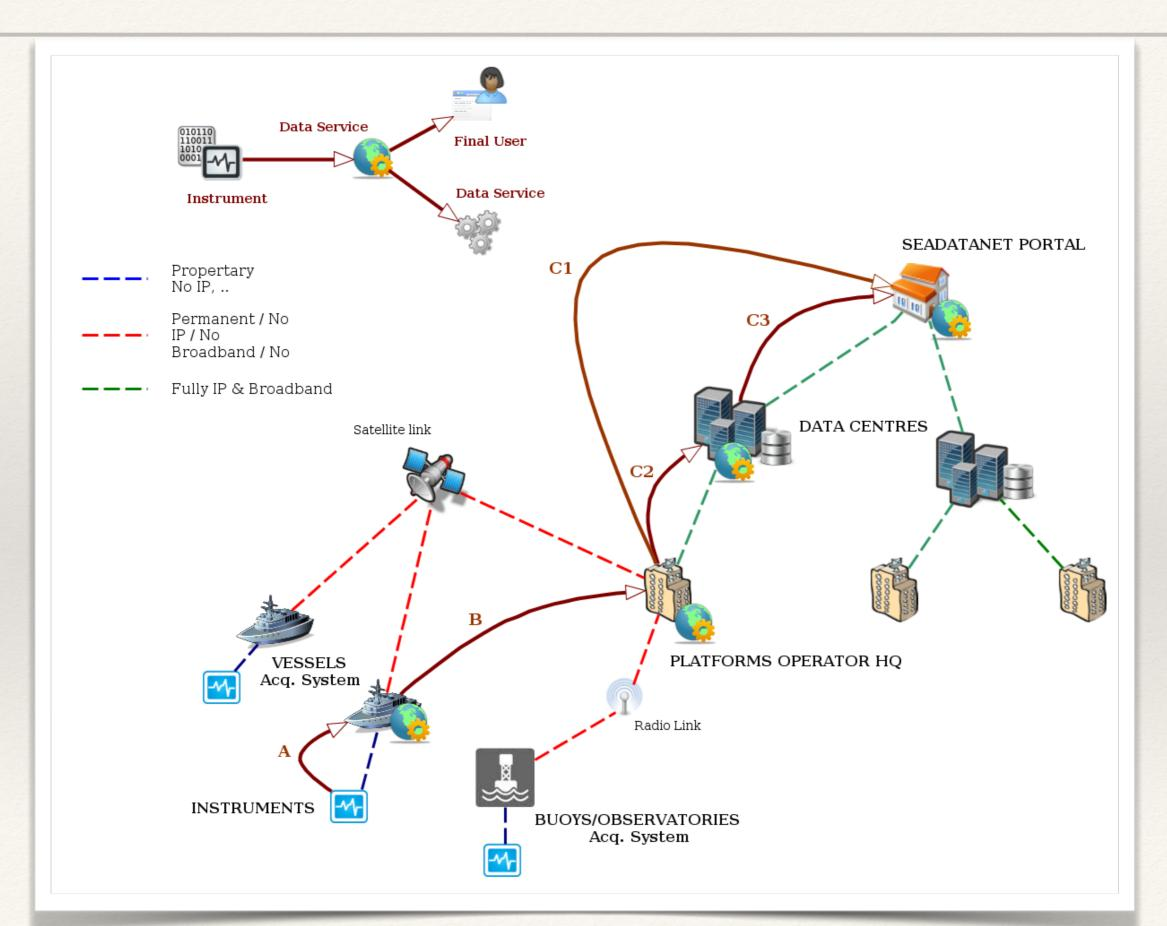
New standards for on-board software development. Eurofleets2 & SeaDataNet2

Jordi Sorribas (UTM - CSIC)





Data Services: General Scenario



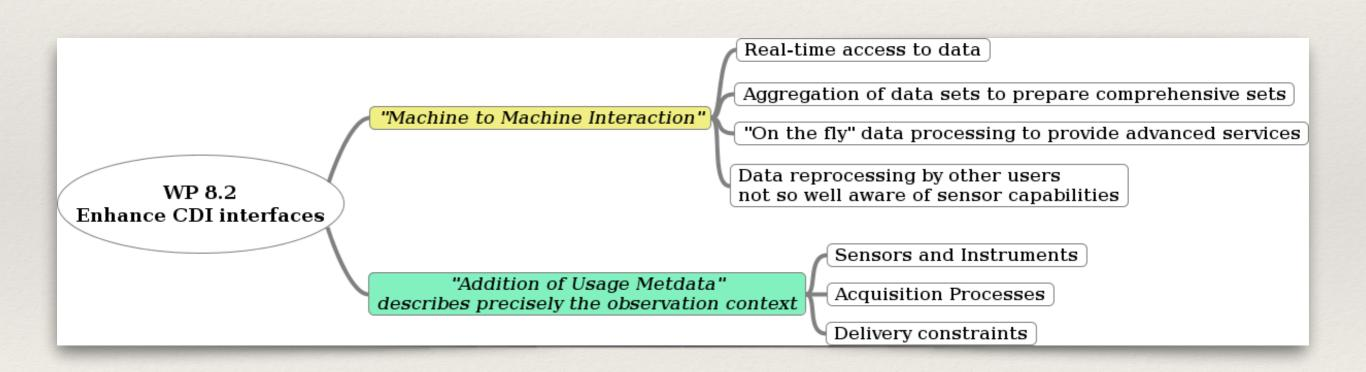
Motivation





- Provide Common Tools, Protocols, Data and Metadata Formats for onboard users
 - * Common standards (open and well extended)
 - * Same procedures (user experience)
- Facilitate data flow from vessels to data centers
 - * Metadata at origin
 - * Near Real Time

WP 8 ("Defining an extended metadata format for the Common Data Index to support operational oceanography and other specific applications")



- * Adoption: Open Geospatial Consortium Sensor Web Enablement (SWE)
 - SensorML (Metadata)
 - + O&M (Metadata & Data)
 - + Sensor Observation Service SOS (Data Service)
- * How SWE standards could be integrated into SDN2
- * SensorML and O&M profile for Research Vessels
- * SensorML and O&M profiles for Fixed Stations
- Sensor Observation Service pilot implementations



SensorML profiles and O&M data models adapted to specific marine observation data.

SensorML and O&M expressions for Research Vessels and Fixed Stations.

Deliverables 8.2 and 8.3 combined

Project Acronym : SeaDataNet II

Project Full Title: SeaDataNet II: Pan-European infrastructure for ocean and marine data management

Grant Agreement Number: 283607

Project Acronym : SeaDataNet II

Project Full Title: SeaDataNet II: Pan-European infrastructure for ocean and marine data management

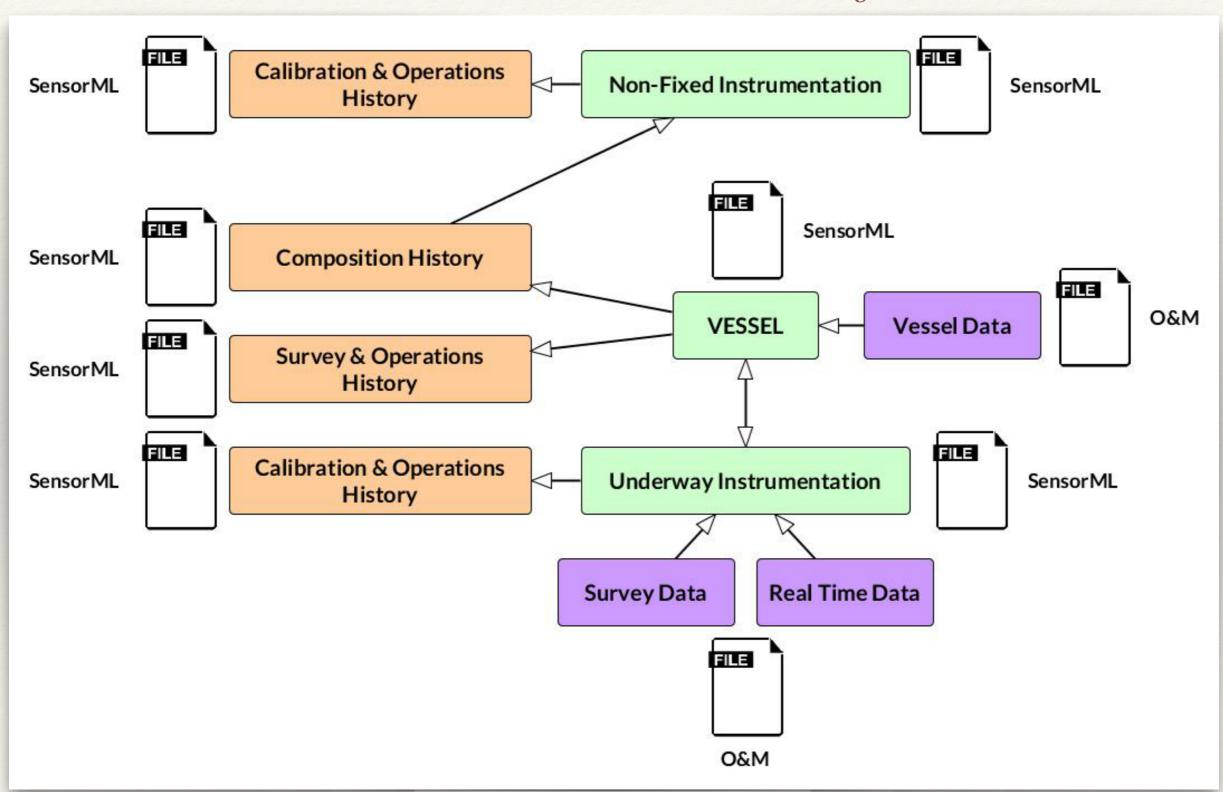
Grant Agreement Number: 283607

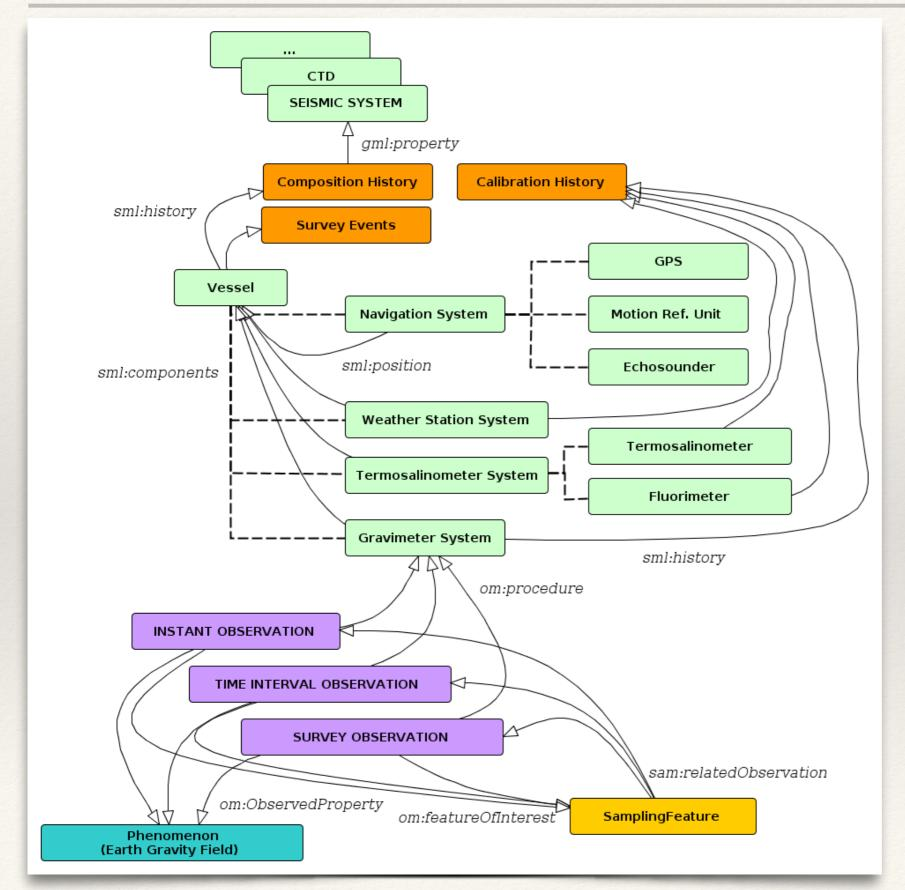


SensorML profiles and O&M data models adapted to specific marine observations data.

sdn-userdesk@seadatanet.org = www.seadatanet.org

Research Vessels (OGC) Profiles

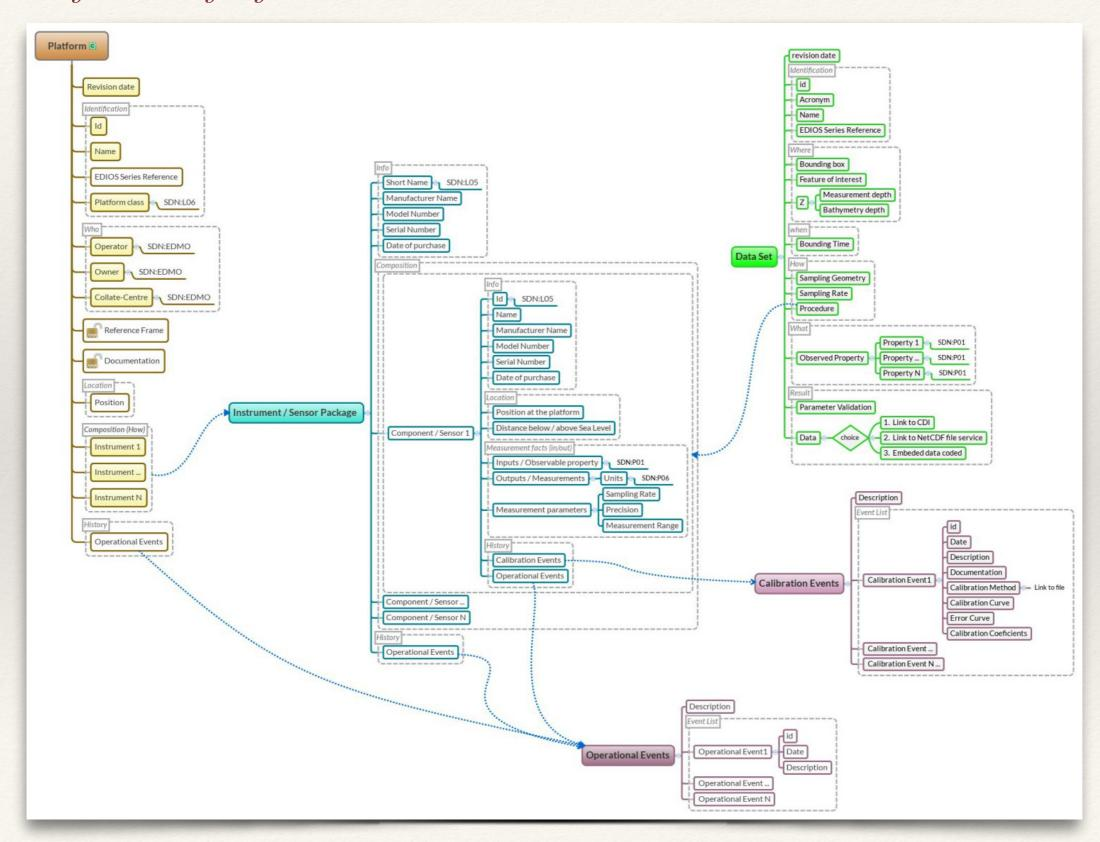




Research Vessels
Instrumentation
Observations
Data

OGC Profiles

Identification of Information Blocks



OGC Profiles

Codification XML (SensorML and O&M schemas)

```
29SG Vessel System.xml x
                                                                                                       4 b
      <?xml version="1.0" encoding="UTF-8"?>
  2 csml:PhysicalSystem xmlns:xsi="http://www.w3.org/2001/XMLSchema-instance"
         xsi:schemaLocation="http://www.opengis.net/sensorml/2.0 http://www.utm.csic.es/SensorWeb/Schema
   3
         xmlns:gco="http://www.isotc211.org/2005/gco" xmlns:gmd="http://www.isotc211.org/2005/gmd"
   4
         xmlns:sml="http://www.opengis.net/sensorml/2.0" xmlns:xlink="http://www.w3.org/1999/xlink"
   5
         xmlns:gml="http://www.opengis.net/gml/3.2" xmlns:swe="http://www.opengis.net/swe/2.0"
   6
         qml:id="ID_29SG_VESSEL_SYSTEM">
   7
   8
   9
                   SYSTEM DESCRIPTION
  10
  11
         <gml:description>The RV Sarmiento de Gamboa, is a multidisciplinary ship with a diesel
  12 🗢
            propulsion twin engines (DC), and low vessel-noise radiated into the sea fully in
  13
            compliance with ICES report No 209, which could support different scenarios
  14
            (oceanography, fishery, seismic, geology, Rov's, etc). It has transverse
  15
            tunnel/azimuthally "combi" bow thruster of 590 kW and a 350 kW stern tunnel thruster for
  16
            Dynamic Positioning (DP) specification SP1, as well as a unique high-performance
  17
            Becker-type rudder, and is designed to support deep sea unmanned vehicles </gml:description>
  18
  19
         <sml:identification>
  20 🗢
            <sml:IdentifierList>
  21 🗢
               <sml:identifier>
  22 🗢
                  <sml:Term definition="uniqueID">
  23 🗢
                     <sml:label>uniqueID</sml:label>
  24
  25
                     <sml:value>SARMIENTO</sml:value>
                  </sml:Term>
  26
  27
               </sml:identifier>
               <sml:identifier>
  28 🗢
                  <sml:Term definition="longName">
  29 🗢
                     <sml:label>Long Name</sml:label>
  30
  31
                     <sml:value>RV SARMIENTO DE GAMBOA</sml:value>
  32
                  </sml:Term>
               </sml:identifier>
  33
```

Step 3

OGC Profiles

Put them to work (Sensor Observation Service)

CAPABILITIES

http://www.utm.csic.es/sos/kvp?service=SOS&request=GetCapabilities

DESCRIBE SENSOR

Navigation System

* http://www.utm.csic.es/sos/kvp?
http://www.utm.csic.es/sos/kvp?
http://www.utm.csic.es/sos/kvp?

Weather Station

* http://www.utm.csic.es/sos/kvp?
http://www.utm.csic.es/sos/kvp?

GET OBSERVATION

Navigation System

http://www.utm.csic.es/sos/kvp?

service=SOS&request=GetObservation&procedure=ID 29SG NAVIGATION SYSTEM

Weather Station

http://www.utm.csic.es/sos/kvp?

service=SOS&request=GetObservation&procedure=ID 29SG WEATHER STATION

JRA3 ("Software and Tools")

Enrich the information services that the vessels can offer inside the infrastructures but also to the rest of the "off-board" community allowing researches and managers to interact with the fleet activities"

- ** Task 13.1 "Developing new features in Eurofleets Automatic Reporting System (EARS)"
- * Task 13.2 "Standardization of the data acquisition process"
- Task 13.3 -"Development of direct e-access to data during survey"

JRA3 ("Software and Tools") Innovative Aspects

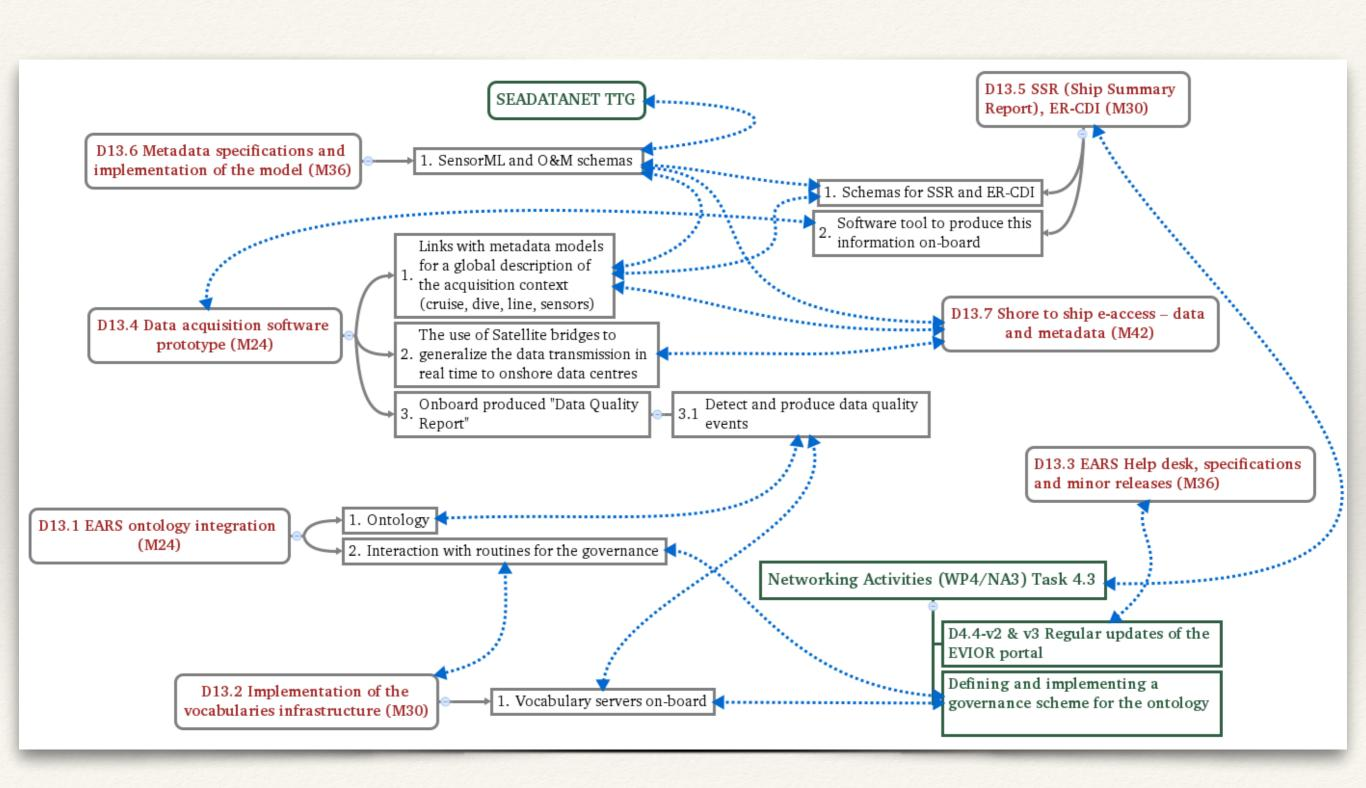
"introduction of an ontology as the basement for event coding and user interface construction. Will suppose an innovative use of the controlled vocabularies on-board research vessels, providing solutions to increase the interoperability of systems ..."

"Use of Open Geospatial Consortium Sensor Web Enablement (SWE) technologies will constitute an element of innovation ... introducing this technology in a very complex and heterogeneous system"

"Break the traditional conception of the research vessels as isolated systems, with the conception of a network of research platforms that can be accessed using Internet technologies with an e-research perspective ..."

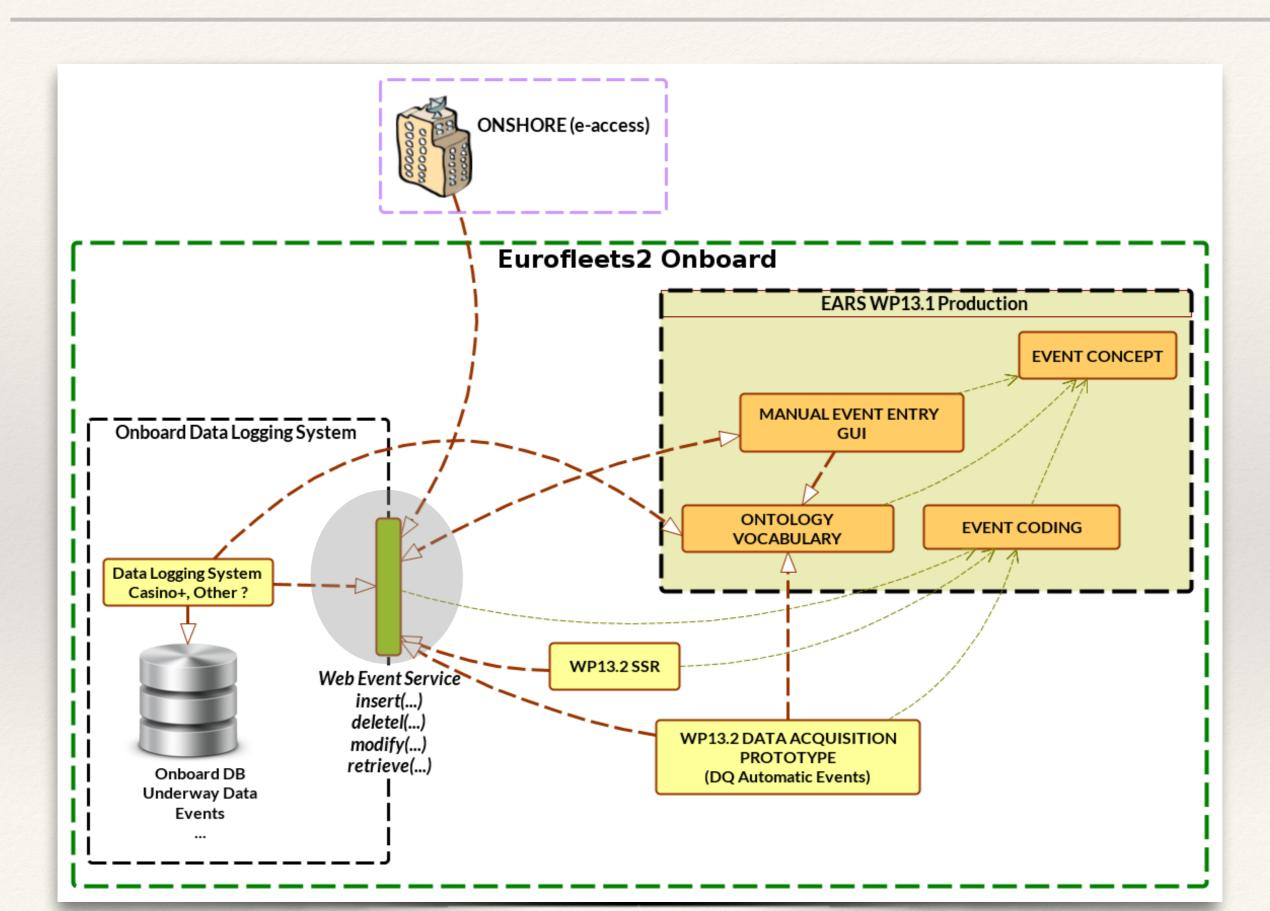
Interactions

EuroFleets2



Common Interface (Web Service)

EuroFleets2



Common Interface (Web Service)

EuroFleets2



EUROFLEETS2 WP13:

Onboard Eurofleets Web Services: Formal Specification

4nd January 2014 – Revision 0.1

Grant Agreement n° 312762

Acronym: EUROFLEETS2

Title: New operational steps towards an alliance of

European research fleets

Activity type: JRA

WP N°: 13 Task N°:

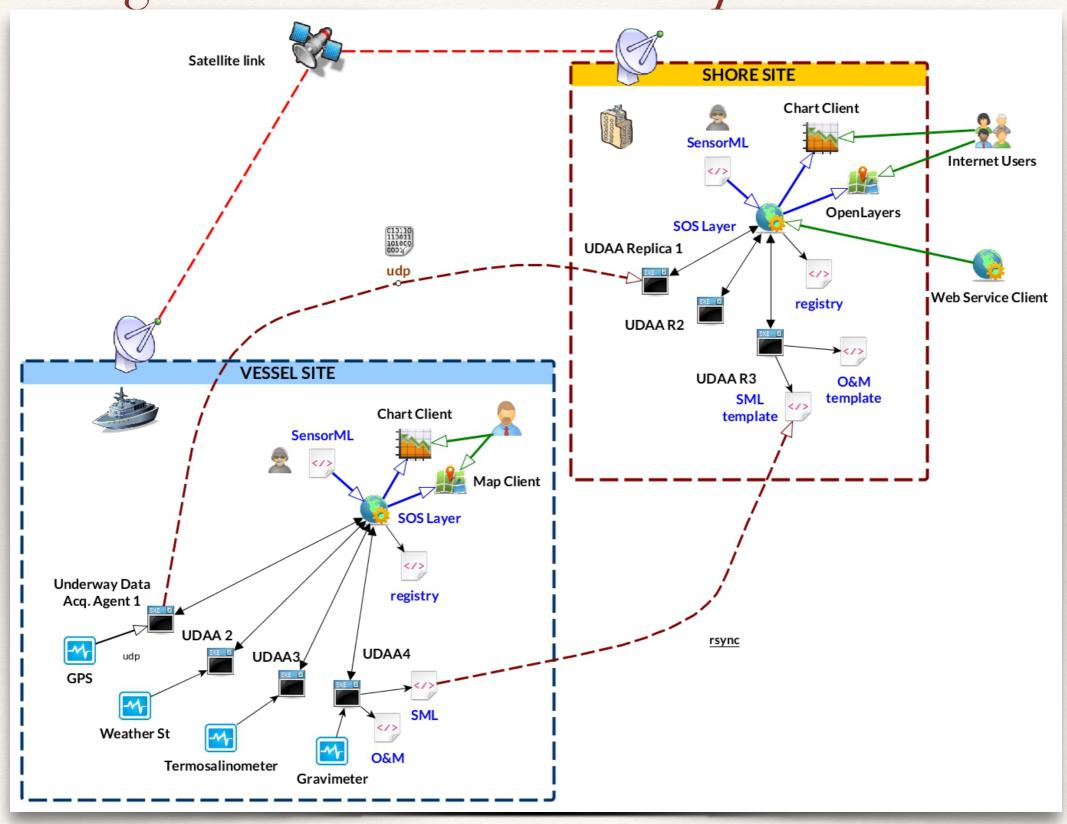
Deliverable/Milestone N°: /

PROPRIETARY RIGHTS STATEMENT

THIS DOCUMENT CONTAINS INFORMATION, WHICH IS PROPRIETARY TO THE **EUROFLEETS** CONSORTIUM. NEITHER THIS DOCUMENT NOR THE INFORMATION CONTAINED HEREIN SHALL BE USED, DUPLICATED OR COMMUNICATED BY ANY MEANS TO ANY THIRD PARTY, IN WHOLE OR IN PARTS, EXCEPT WITH THE PRIOR WRITTEN CONSENT OF THE **EUROFLEETS** COORDINATOR. THIS RESTRICTION LEGEND SHALL NOT BE ALTERED OR OBLITERATED ON OR FROM THIS DOCUMENT.

Reference : Onboard Eurofleets Web Services: Formal Specification Security : Consortium Only or Public

Introducing SWE in onboard Data Acquisition



Production of En-Route Information

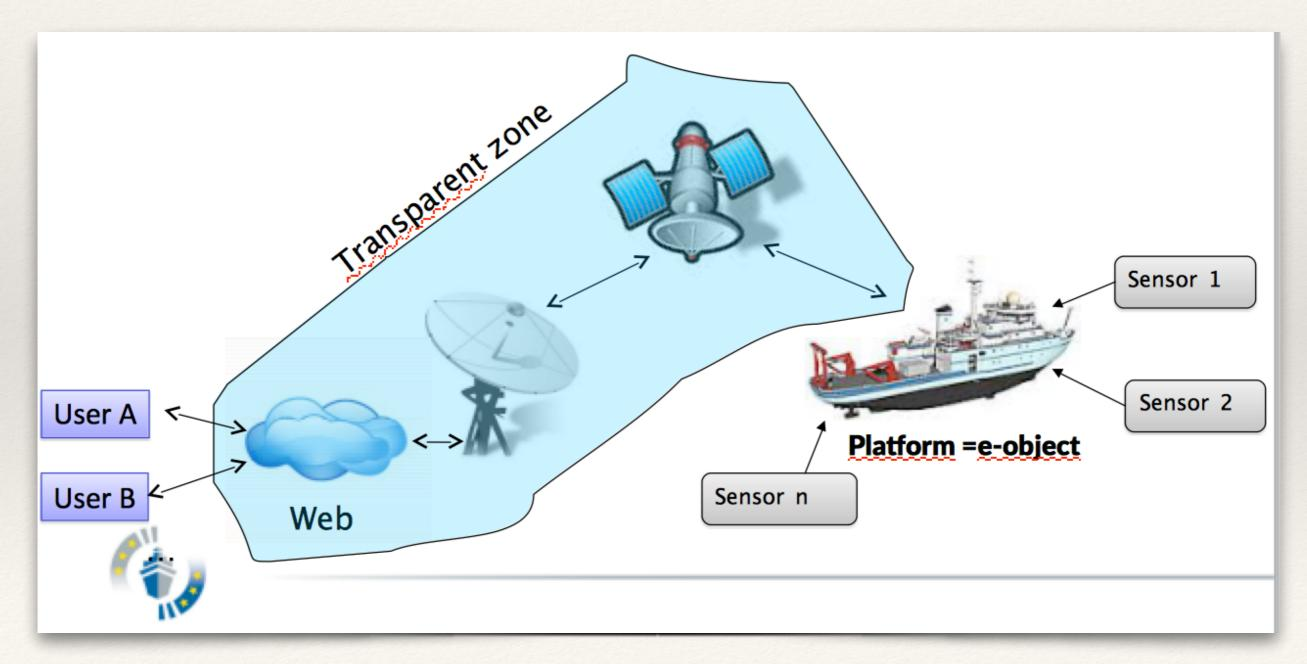
Ship Summary Report

- Eurofleets 1 Ship Summary Report
- SensorML expression

En-Route Common Data Index (ER-CDI)

- Onboard produced datasets
- Underway data
- * Samples/in-situ measurements/observations
- * Harvested from Events (EARS, EARS GUI)
- * Not a final CDI as conceived in NODCs
- * Reduced expression SeaDataNet CDI

- * Events History
- * Remote Data access
- * Team work (Collaboration)
- * Remote Assistance and Maintennance



"Thank you for your attention"

- SeaDataNet2 TTG and Eurofleets2 JRA3 team